



Kenton C. Ward, CFM Surveyor of Hamilton County Phone (317) 776-8495 Fax (317) 776-9628 Suite 188 One Hamilton County Square Noblesville, Indiana 46060-2230

March 1, 2011

TO: Hamilton County Drainage Board

RE: Lion Creek Drain, Longridge Estates Section 4 Arm

Attached is a petition filed by Platinum Properties, LLC, along with a non-enforcement request, plans, calculations, quantity summary and assessment roll for the Longridge Estates Section 4 Arm, Lion Creek Drain to be located in Clay Township. I have reviewed the submittals and petition and have found each to be in proper form.

I have made a personal inspection of the land described in the petition. Upon doing so, I believe that the drain is practicable, will improve the public health, benefit a public highway, and be of public utility and that the costs, damages and expenses of the proposed drain will probably be less than the benefits accruing to the owners of land likely to be benefited. The drain will consist of the following:

12" RCP 30 ft.

15" RCP

98 ft.

6" SSD

1,240 ft.

Open Ditch

80 ft.

The total length of the drain will be 1,448 feet.

The open ditch listed above is from Str. 161 to the flowline of existing Lion Creek Regulated Drain. This open ditch enters the Lion Creek Drain on parcel 17-09-30-00-05-078.000 which is owned by the Carmel Dads Club, Inc. This tract is Park Block "N" as shown on the secondary plat for Claybourne, Section 3, Block "N" is designated as a drainage easement.

The subsurface drains (SSD) to be part of the regulated drain are those located under the curbs. Only the main SSD lines which are located within the right of way are to be maintained as regulated drain. Laterals for individual lots will not be considered part of the regulated drain.

I have reviewed the plans and believe the drain will benefit each lot equally. Therefore, I recommend each lot be assessed equally. I also believe that no damages will result to landowners by the construction of this drain. I recommend a maintenance assessment of \$65.00 per platted lot, \$10.00 per acre for common areas, with a \$65.00 minimum, and \$10.00 per acre for roadways. With this assessment the total annual assessment for this drain/this section will be \$1,061.00.

The petitioner has submitted surety for the proposed drain at this time. The sureties which are in the form of a Performance Bond are as follows:

Agent: Fidelity and Deposit Company of Maryland

Date: July 23, 2010 Number: 8972350

For: Storm Sewers & Sub-Surface Drains

Amount: \$24,238.00

I believe this proposed drain meets the requirements for Urban Drain Classification as set out in IC 36-9-27-67 to 69. Therefore, this drain shall be designated as an Urban Drain.

I recommend that upon approval of the above proposed drain that the Board also approve the attached non-enforcement request. The request is for the reduction of the regulated drain easement to those easement widths as shown on the secondary plat for Longridge Estates Section 4 as recorded in the office of the Hamilton County Recorder.

I recommend the Board set a hearing for this proposed drain for April 25, 2011.

Kenton C. Ward, CFM Hamilton County Surveyor

KCW/pl1

STATE OF INDIANA)	(Revised 00/08/04)
COUNTY OF HAMILTON)	
TO: HAMILTON COUNTY DRAINAGE BOARD % Hamilton County Surveyor One Hamilton County Square, Suite 188 Noblesville, IN. 46060-2230	
In the matter of Four Drain Petition	Subdivision, Section

Petitioner is the owner of all lots in the land affected by the proposed new regulated drain. The drainage will affect various lots in LongRidge Estates, Section 4, a subdivision in Hamilton County, Indiana. The general route of such drainage shall be in existing easements and along public roads as shown in the plans on file in the Surveyor's Office.

m --- 1 02/00/04\

Petitioner believes that the cost, damages and expenses of the proposed improvement will be less than the benefits which will result to the owners of the land likely to be benefited thereby. Petitioner believes the proposed improvements will:

- (a) improve public health
- (b) benefit a public street
- (c) be of public utility

Petitioner agrees to pay the cost of construction of the drainage system and requests periodic maintenance assessments by the Board thereafter.

The Petitioner also agrees to the following:

- To provide the Drainage Board a Performance Bond or Non-Revocable Letter of Credit
 for the portion of the drainage system which will be made a regulated drain. The bond
 will be in the amount of 120% of the Engineer's estimate. The bond will be in effect
 until construction of 100% of the system is completed and so certified by the Engineer.
- 2. The Petitioner shall retain an Engineer throughout the construction phase. At completion of the project the Petitioner's Engineer shall certify that the drainage system which is to be maintained as a regulated drain has been constructed as per construction plans.
- 3. The Petitioner agrees to request in writing to the County Surveyor any changes from the approved plan and must receive written authorization from the County Surveyor prior to implementation of the change. All changes shall be documented and given to the Surveyor to be placed in the Drain file.
- 4. The Petitioner shall instruct his Engineer to provide a reproducible print on a 24" x 36" Mylar of the final design of the Drainage System. This shall be submitted to the County Surveyor prior to the release of the Performance Bond.
- 5. The Petitioner shall comply with the Erosion Control Plan as specified on the construction plans. Failure to comply with the Erosion Control Plan shall be determined by the Board as being an obstruction to the drainage system. The County Surveyor shall immediately install or repair the needed measures at Petitioners cost as per IC 36-9-27-46.

The Petitioner further requests that the Drain be classified as an Urban Drain as per IC 36-9-27-69(d).

RECORDED OWNER(S) OF LAND INVOLVED

Str Brown		
Signed	Signed	***************************************
Steve Broermann		
Printed Name	Printed Name	
March 2, 2007		
Date	Date	-
Signed	Signed	*\$\psi\psi\psi\psi\psi\psi\psi\psi\psi\psi
Printed Name	Printed Name	
Date	Date	



Date: 7/20/2010

To: Greg Hoyes

Hamilton County Surveyors Office One Hamilton County Square Noblesville, IN 46060-2230

From: Tim Walter

Platinum Properties, LLC 9757 Westpoint Drive, Suite 600

Indianapolis, IN 46256

Long Ridge Estates Section 4 Performance Bond Cost Estimate

ltem No.	ltem		Unit	Uı	nit Cost	Quantities		Cost
1	Erosion Control (Bonded with Carmel)	Total				N	one	Required
2	Storm Drainage							············
	12" Pipe		LF	\$	24.83	30	\$	745
	15" Pipe		LF	\$	28.54	98	\$	2,797
	15" End Section		EA	\$	864.00	1	\$	864
	15" Trash Guard		EA	\$	264.00	1	\$	264
	Large Storm Manholes & Double Inlets		EA	\$	2,839.20	2	\$	5,678
	Hood for Catch Basin		EA	\$	583.20	1	\$	583
	Granular Backfill and Bedding		TON	\$	12.15	85	\$	1,033
		Sub-total					\$	11,964
	Sub-surface Drains - under curb		LF	\$	5.52	1,231	\$	6,795
	Sub-surface Drains - sump laterals		EA	\$	130.80	11	\$	1,439
	·	Total					\$	20,198
3	Monuments & Markers							
	Lot Corner Monuments		Lot	\$	100.00	11.00	\$	1,100
	Street Centerline Monumentation		EA	\$	150.00	4.00	\$	600
		Total					\$	1,700
		Grand Total					\$	21,898

Bond Amount (120% to nearest thousand)

BY:

Timothy J. Walter, P.E.

Indiana Registration No. 19900152

26,277



ITC Acceptance Company 2929 S. Holt Road Indianapolis, IN 46241

SUBDIVISION BOND

Bond # הסורבר

Principal Amount: \$2,040.00

KNOW ALL MEN BY THESE PRESENTS, that we, PPV, LLC as Principal, and ITC Acceptance Company, 2929 S. Holt Road, Indianapolis, IN 46241 as Surety, are held and firmly bound unto the Hamilton County Board of Commissioners in the sum of Two Thousand Forty and No/100 Dollars (\$2,040.00) for the payment of which, well and truly to be made, we jointly and severally bind ourselves, our heirs, legatees, executors, administrators, personal representatives, successors and assigns firmly by these presents.

Sealed with our seals and dated this 37 day of July, 2010.

THE CONDITIONS OF THE ABOVE OBLIGATION ARE SUCH THAT:

Whereas, the Hamilton County Board of Commissioners has granted a permit to construct Long Ridge Estates Section 4, Monuments and Markers.

Now, if said PPV, LLC shall improve said Long Ridge Estates Section 4 in accordance with the specifications and regulations of the Hamilton County Board of Commissioners and comply with all of the provisions of said permit then this obligation to be void, otherwise to be and remain in full force and effect.

ITC Acceptain

My Commission Expires $Q_{1}-19-15$

Morgan County

PPV, LLC

HCDB-2010-00026



Bond No.	8972350

SUBDIVISION/SITE IMPROVEMENT BOND

METHE ON	HORDHORION IN THE THE
KNOW ALL MEN BY THESE PRESENTS, that we,	NSTRUCTION, INC. AND PPV, LLC
as Principal, and COMPANY OF MARYLAND , of OWINGS	MILLŞ MD , as Surety, are held
and firmly bound unto the	
HAMILTON COUNTY BOARD OF COMMISSIONERS	
as Obligee, in the sum of TWENTY FOUR THOUSAND TWO HUNDRED	THIRTY EIGHT AND NO/100
(\$	of which, well and truly to be made, we
jointly and severally bind ourselves, our executors, administrators, presents.	successors, and assigns, firmly by these
WHEREAS, the Principal has agreed to perform the various in plan(s)/specification(s)/agreement, prepared by	nprovements as detailed by either the
to the subdivision known as	
LONG RIDGE ESTATES SECTION 4 - STORM SEWER AND SUBSUR	RFACE DRAIN
NOW THEREFORE, THE CONDITION OF THIS OBLIGATION shall perform and complete said improvements to said developm plan (s)/specification(s)/agreement, then this obligation shall be verified force and effect. THIS BOND WILL TERMINATE upon written acceptance of the Principal and/or Surety.	nent in accordance with either the void, otherwise to be and remain in
Sealed with our seals and dated this 2300 day of July	1
By: Volent Derlo	·)
By: Dennith R	Principal Rumuu
1	Principal
FIDELITY AND DEPOSIT	COMPANY OF MARYLAND
By: / link	July
NICK J. RUTIGLÍANO	, Attorney-in-fact

CON76100ZZ0501f

Power of Attorney FIDELITY AND DEPOSIT COMPANY OF MARYLAND

KNOW ALL MEN BY THESE PRESENTS: That the FIDELITY AND DEPOSIT COMPANY OF MARYLAND, a corporation of the State of Maryland, by WILLIAM J. MILLS, Vice President, and ERIC D. BARNES, Assistant Secretary. in pursuance of authority granted by Article VI, Section 2, of the By-Laws of said Company, which are set forth on the reverse side hereof and are hereby certified to be in full force and effect on the date hereof and are hereby nominate, constitute and appoint Nick J. RUTIGLIANO, Timothy J. TAYLOR and Robert M. RUTIGLIANO, all of Indianapolis, Indiana, EACH its true and lawful agent and Attorney-in-Fact, to make, execute seal and deliver for and or its behalf as surety, and as its act and deed: any and all bonds and undertakings, and the execution of slich doubt or undertakings in pursuance of these presents, shall be as binding upon said Company as fully and any totall-intents and purposes, as if they had been duly executed and acknowledged by the regularly elected univers of the Company at its office in Baltimore, Md., in their own proper persons. This power of attorney revokes that issued on behalf of Nick J. Rutigliano, Timothy J. Taylor, Robert M. Rutigliano, dated fanuary 22, 2003.

The said Assistant Secretary does hereby certify that the extract set forth on the reverse side hereof is a true copy of Article VI, Section 2, of the By-Laws of said Company, and is now in force.

IN WITNESS WHEREOF, the said Vice-President and Assistant Secretary have hereunto subscribed their names and affixed the Corporate Seal of the said FIDELITY AND DEPOSIT COMPANY OF MARYLAND, this 27th day of March, A.D. 2003.

ATTEST:

FIDELITY AND DEPOSIT COMPANY OF MARYLAND



Lie D. Barres

Eric D. Barnes

Assistant Secretary

Vice President

State of Maryland City of Baltimore ss:

On this 27th day of March, A.D. 2003, before the subscriber, a Notary Public of the State of Maryland, duly commissioned and qualified, came WILLIAM J. MILLS, Vice President, and ERIC D. BARNES, Assistant Secretary of the FIDELITY AND DEPOSIT COMPANY OF MARYLAND, to me personally known to be the individuals and officers described in and who executed the preceding instrument, and they each acknowledged the execution of the same, and being by me duly sworn, severally and each for himself deposeth and saith, that they are the said officers of the Company aforesaid, and that the seal affixed to the preceding instrument is the Corporate Seal of said Company, and that the said Corporate Seal and their signatures as such officers were duly affixed and subscribed to the said instrument by the authority and direction of the said Corporation.

IN TESTIMONY WHEREOF, I have hereunto set my hand and affixed my Official Seal the day and year first above written.

Constance A. Dunn

Notary Public

My Commission Expires: July 14, 2011

Constance a Dunn

FINDINGS AND ORDER

CONCERNING THE MAINTENANCE OF THE

Lion Creek Drain, Longridge Estates Section 4 Arm

On this **25th** day of April, 2011, the Hamilton County Drainage Board has held a hearing on the Maintenance Report and Schedule of Assessments of the Lion Creek Drain, Longridge Estates Section 4 Arm.

Evidence has been heard. Objections were presented and considered. The Board then adopted the original/amended Schedule of Assessments. The Board now finds that the annual maintenance assessment will be less than the benefits to the landowners and issues this order declaring that this Maintenance Fund be established.

HAMILTON COUNTY DRAINAGE BOARD

President

Member

Member

Attest: Leputto Maskey

BEFORE THE HAMILTON COUNTY DRAINAGE BOARD IN THE MATTER OF

Lion Creek Drain, Longridge Estates Section 4 Arm

NOTICE

То	Whom	Ιt	May	Concern	and:	

Notice is hereby given of the hearing of the Hamilton County Drainage Board on the Lion Creek Drain, Longridge Estates Section 4 Arm on April 25, 2011 at 9:05 A.M. in Commissioners Court, Hamilton County Judicial Center, One Hamilton County Square, Noblesville, Indiana, and which construction and maintenance reports of the Surveyor and the Schedule of Assessments made by the Drainage Board have been filed and are available for public inspection in the office of the Hamilton County Surveyor.

Hamilton County Drainage Board

Attest: Lynette Mosbaugh

ONE TIME ONLY

BEFORE THE HAMILTON COUNTY DRAINAGE BOARD IN THE MATTER OF THE

Lion Creek Drain, Longridge Estates Section 4 Arm

NOTICE

Notice is hereby given pursuant to Section 405 of the 1965 Indiana Drainage Code that this Board, prior to final adjournment on April 25, 2011 has issued an order adopting the Schedule of Assessments, filed the same and made public announcement thereof at the hearing and ordered publication. If judicial review of the findings and order of the Board is not requested pursuant to Article Eight of this code within twenty (20) days from the date of this publication, the order shall be conclusive.

Hamilton County Drainage Board

Attest: Lynette Mosbaugh

ONE TIME ONLY





Kenton C. Ward, CFM Surveyor of Hamilton County Phone (317) 776-8495 Fax (317) 776-9628

Suite 188 One Hamilton County Square Noblesville, Indiana 46060-2230

To: Hamilton County Drainage Board

May 13, 2011

Re: Lion Creek Drain: Longridge Estates Section 4

Attached are as-builts, certificate of completion & compliance, and other information for Longridge Estates Section 4. An inspection of the drainage facilities for this section has been made and the facilities were found to be complete and acceptable.

During construction, changes were made to the drain, which will alter the plans submitted with my report for this drain-dated March 1, 2011. The report was approved by the Board at the hearing held April 25, 2011. (See Drainage Board Minutes Book 12, Pages 350-352) The changes are as follows:

The length of the 6" SSD was shortened from 1240 feet to 1238 feet.

The length of the drain due to the changes described above is now 1410 feet.

The non-enforcement was approved by the Board at its meeting on April 25, 2011 and recorded under instrument #2011023524. The following sureties were guaranteed by Fidelity and Deposit Co. of Maryland and released by the Board on its May 23, 2011 meeting.

Bond-LC No: 8972350 **Insured For:** Storm Sewers

Amount: \$24,238.00 **Issue Date:** July 23, 2010

I recommend the Board approve the drain's construction as complete and acceptable.

Sincerely.

Kenton C. Ward, CFM

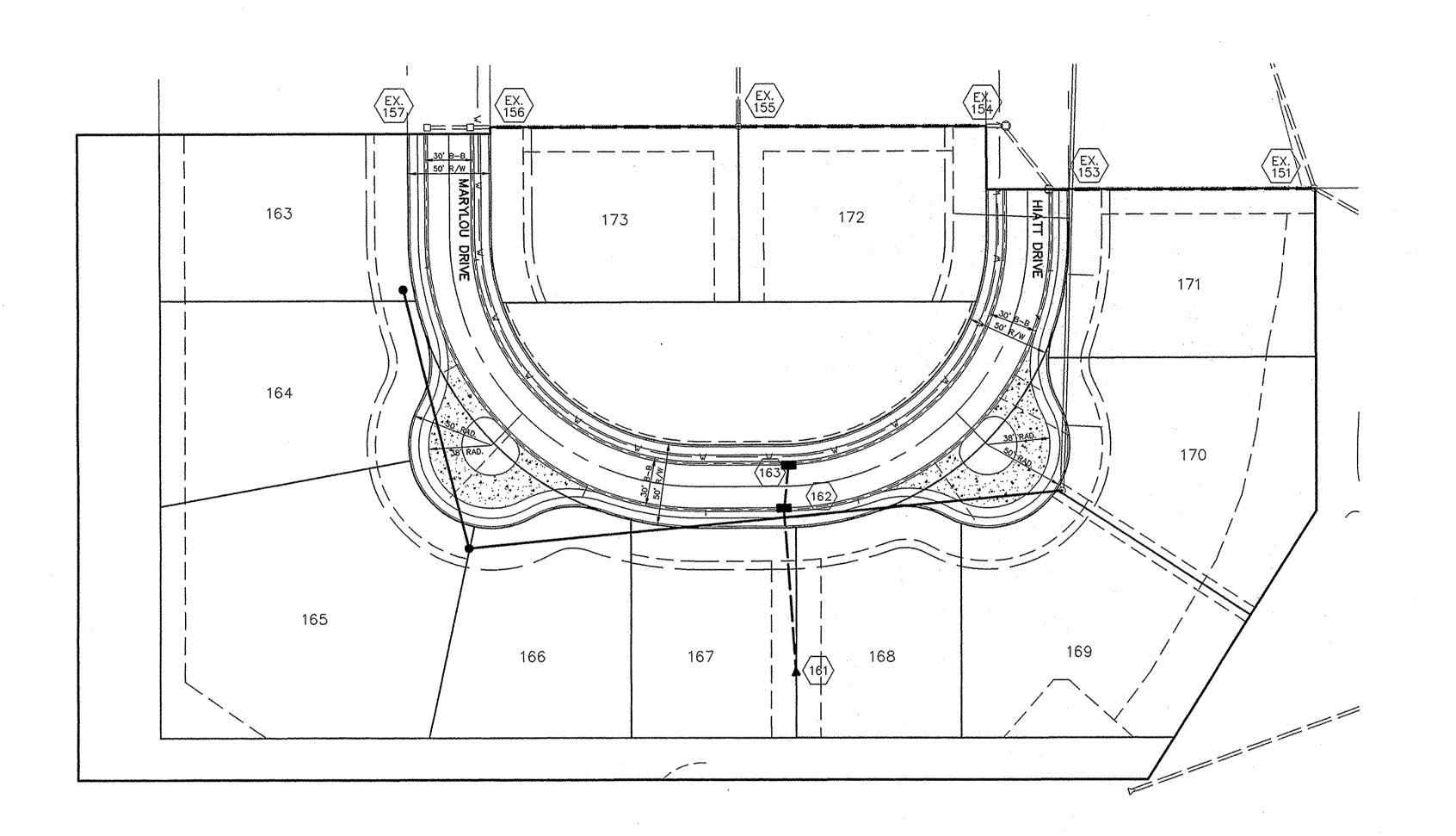
Hamilton County Surveyor

KCW/slm

CERTIFICATE OF COMPLETION AND COMPLIANCE

To: Hamilton County Surveyor

Re	, LongRidge, Sec	ction 4
I la	ereby certify that:	
1.	I am a Registered	l Land Surveyor or Engineer in the State of Indiana.
2.	I am familiar wit	h the plans and specifications for the above referenced subdivision.
3.		observed and supervised the completion of the drainage facilities erenced subdivision.
4.		lities within the above referenced subdivision to the best of my mation and belief have been installed and completed in conformity I specifications.
5.	knowledge, infor	ilities within the above referenced subdivision to the best of my mation and belief have been correctly represented on the Record I Record Drawings and the Structure Data Spreadsheet.
Sig	mature:	Date: November 9, 2010
Ту	pe or Print Name:	Dennis D. Olmstead - Stoeppelwerth & Associates, Inc.
Bu	siness Address: _	7965 East 106th Street
	No.	Fishers, Indiana 46038
Tel	lephone Number:	(317) 849-5935
	SEAL	INDIANA REGISTRATION NUMBER 90012



-EXISTING GRADE

30 L.F. 0.37% 0.30%

12" R.C.P

PROPOSED GRADE

		Cl	JRB INLET TAE	3LE		
PIPE SIZE	STRUCTURES LESS THAN 48" FROM T/C TO INVERT	STRUCTURES GREATER THAN 48" FROM T/C TO INVERT	ANGLE AND QUALITY OF PIPES WILL REQUIRE SPECIAL DESIGN	STEPS REQUIRED	CURB CASTING *R-3501 N	CASTING *3501 TL & TR
12" to 18"	2'x2'		DESIGN APPROVAL	No	Yes	Yes
18" or 21"		мн/вох	DESIGN APPROVAL	Yes	Yes	Yes
21" or 27"	2'x3'*		DESIGN APPROVAL	No	No	· Yes
24" or LARGER	DESIGN APPROVAL	·	DESIGN APPROVAL	No	No	Yes
24" or LARGER		MH/BOX	DESIGN APPROVAL	Yes**	Yes	Yes

** INCOMING AND OUT GOING PIPES EFFECT STEPS IN THIS STRUCTURE

SPECIAL NOTE:
STRUCTURES DEEPER THAN 48" FROM T/C TO INVERT WILL BE A
M.H. OR A BOX WITH STEPS UNLESS SPECIAL DESIGN IS APPROVED. SPECIAL NOTE: STRUCTURES WILL BE DESIGNED FOR MAXIMUM FLOW IN PIPES

SPECIAL NOTE: COUNTY MAY REQUIRE STEPS TO BE INSTALLED AFTER STRUCTURE IS SET, TO IMPROVE ACCESS.

CONSTRUCTION TOLERANCE FOR YARD INLETS WILL BE +0.0' TO -0.20'

"EXCEPT FOR FORCE MAINS, CONTRACTOR TO INSTALL CONCRETE CRADLES WHEN THE VERTICAL SEPARATION (AS MEASURED FROM THE EXTERIOR OF THE PIPES) BETWEEN SANITARY SEWER FACILITIES AND STORM SEWERS IS 18" OR LESS."

ALL MANHOLES TO BE CONSTRUCTED WITH ONE 4" RISER RING (NO MORE, NO LESS) TO ESTABLISH PLAN CASTING GRADE.

THERE SHALL BE NO MANHOLES OR WATER VALVES WITHIN THE STREET PAVEMENT, CURBS, SIDEWALKS, OR ASPHALT PATHS



DENOTES FULL DEPTH GRANULAR BACKFILL PER CITY STANDARDS NOTED ON SHEET C804

RECORD DRAWING



No. 900012

DATE


SCALE: 1"= 50'

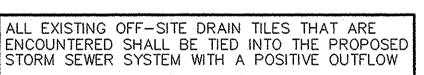


ALL EXISTING OFF-SITE DRAIN TILES THAT ARE

ALL STORM SEWER CASTINGS SHALL BE LABELED "DUMP NO WASTE-DRAINS TO WATERWAY".

NOTE: FOR INSTALLATION OF STORM MAINS, WATER MAINS, SANITARY MAINS, WATER SERVICE LATERALS, SANITARY SERVICE LATERALS UNDER CITY STREETS, REGARDLESS OF THE JURISDICTION OF THE UTILITY, THE MINIMUM COVER FROM THE TOP OF THE INSTALLED PAVEMENT TO THE TOP OF THE INSTALLED PIPE SHALL BE THE PAVEMENT SECTION THICKNESS (ALL BITUMINOUS AND AGGREGATE MATERIAL ABOVE THE SUBGRADE) PLUS 1-0", BUT UNDER NO CIRCUMSTANCES SHALL THE COVER ALONG ANY PART OF THE PIPE FROM THE FINAL PAVEMENT ELEVATION TO THE TOP OF THE PIPE BE LESS THAN 2.5 FEET.





PLAN SEWER TORM

CHECKED BY: EEF

This copy is from the Digital Archive of the Hamilton County Surveyor's Office; Noblesville, In 46060

PROFILE ESTATE: FOUR શ્ર ONGRIDGE

STOEPPELWE
CONSULTING E
9940 Allison
Phone: (317)

No. 19358

STATE OF

DRAWN BY: BAH

s & a job no. 47425S4